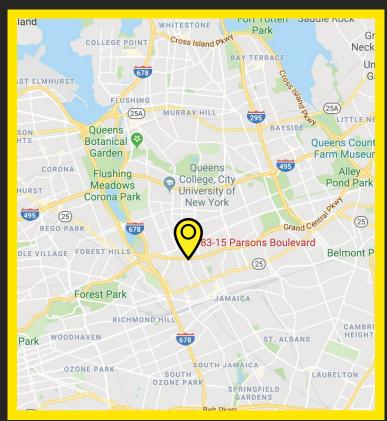


## **PROPERTY HIGHLIGHTS**

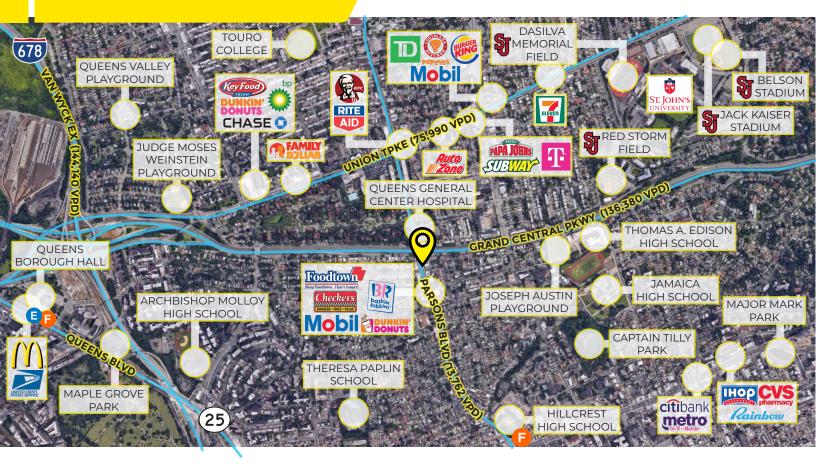
- Close to Queens Hospital, St. John'sUniversity and train
- Right off highly trafficked Grand CentralParkway
- On Parsons Blvd commercial throughfare
- Q25 (Ridership: 19,404/Day) and Q34 (Ridership: 4,143 /Day) Bus Stop on Location



## **LOCATOR MAP**




## TRADE AND TRAIN MAP



## **DEMOGRAPHICS**





2018 SUMMARY	1 MILE	3 MILE	5 MILE
Population	111,817	730,910	1,835,690
Households	36,248	245,957	605,522
Families	24,366	169,158	425,346
Average Household Size	2.95	2.93	3.00
Owner Occupied Housing Units	13,236	115,987	282,229
Renter Occupied Housing Units	23,013	129,970	323,293
Median Age	36.4	38.9	38.7
	4		
Median Household Income	\$58,749	\$63,379	\$61,761
	¢70.400	to ( 00 )	404440
Average Household Income	\$78,489	\$86,984	\$84,163

2023 SUMMARY	1 MILE	3 MILE	5 MILE
Population	115,425	749,980	1,881,761
Households	37,147	250,635	616,613
Families	24,924	171,969	432,112
Average Household Size	2.98	2.95	3.02
Owner Occupied Housing Units	14,343	124,812	303,377
Renter Occupied Housing Units	22,804	125,823	313,236
Median Age	37.8	40.0	40.0
Median Household Income	\$67,519	\$74,257	\$71,510
Average Household Income	\$93,205	\$102,836	\$99,279

